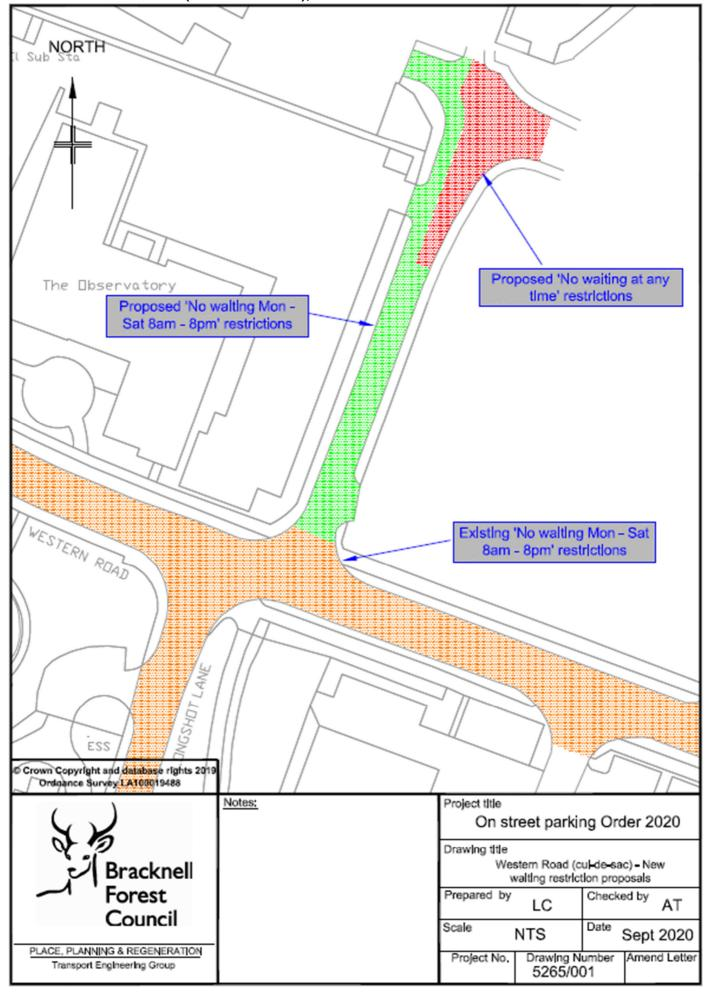
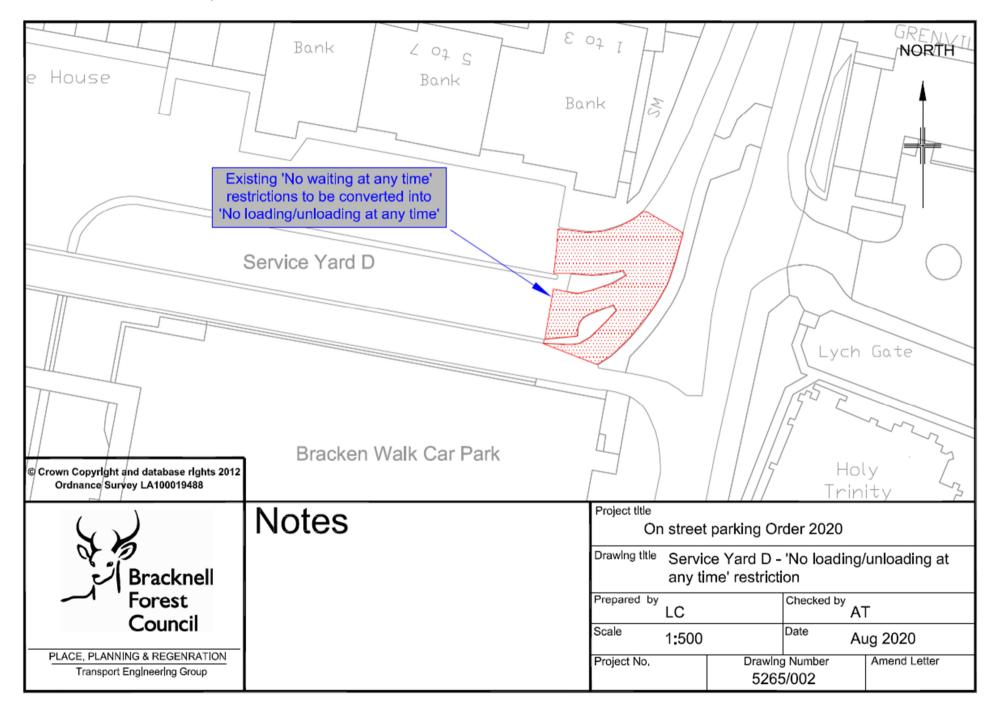
ANNEX A - ADVERTISED PROPOSAL PLANS

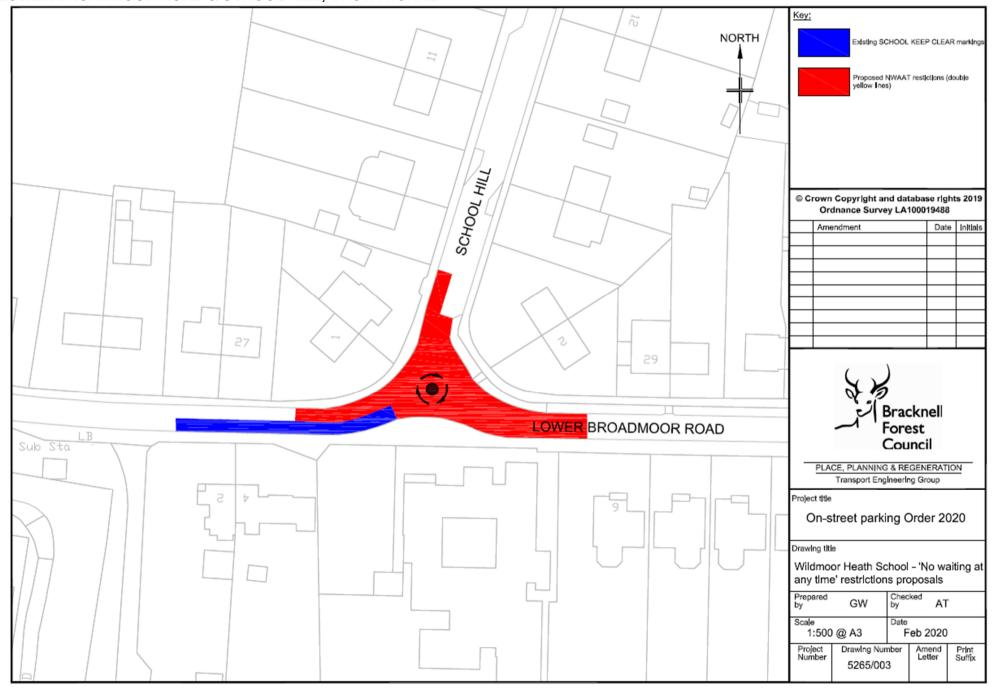
A - WESTERN ROAD (SERVICE ROAD), BRACKNELL



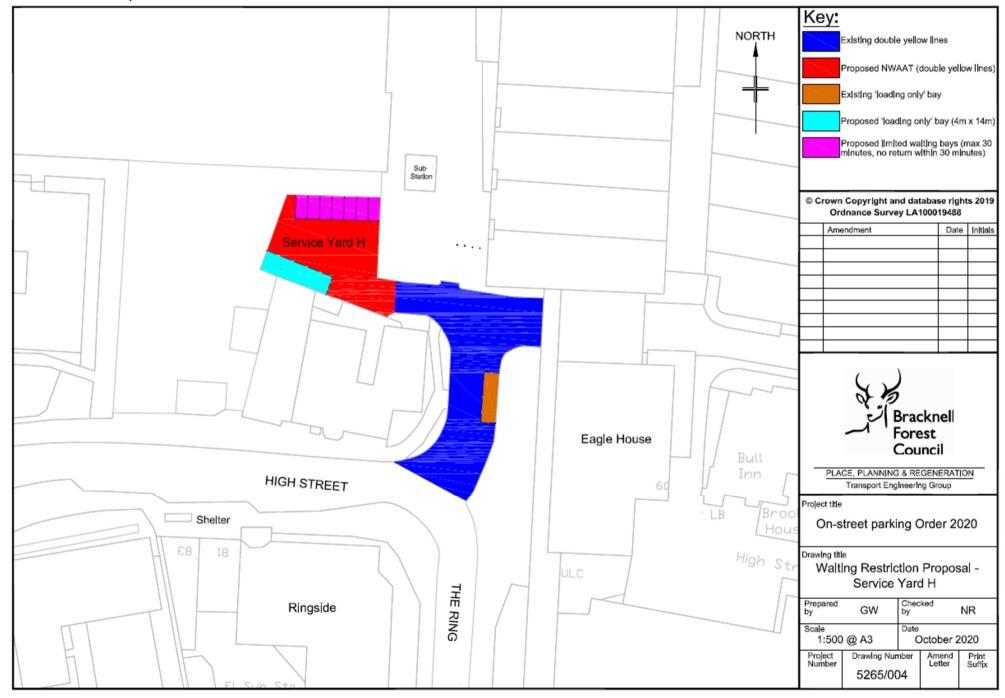
B - SERVICE YARD D ENTRANCE, BRACKNELL



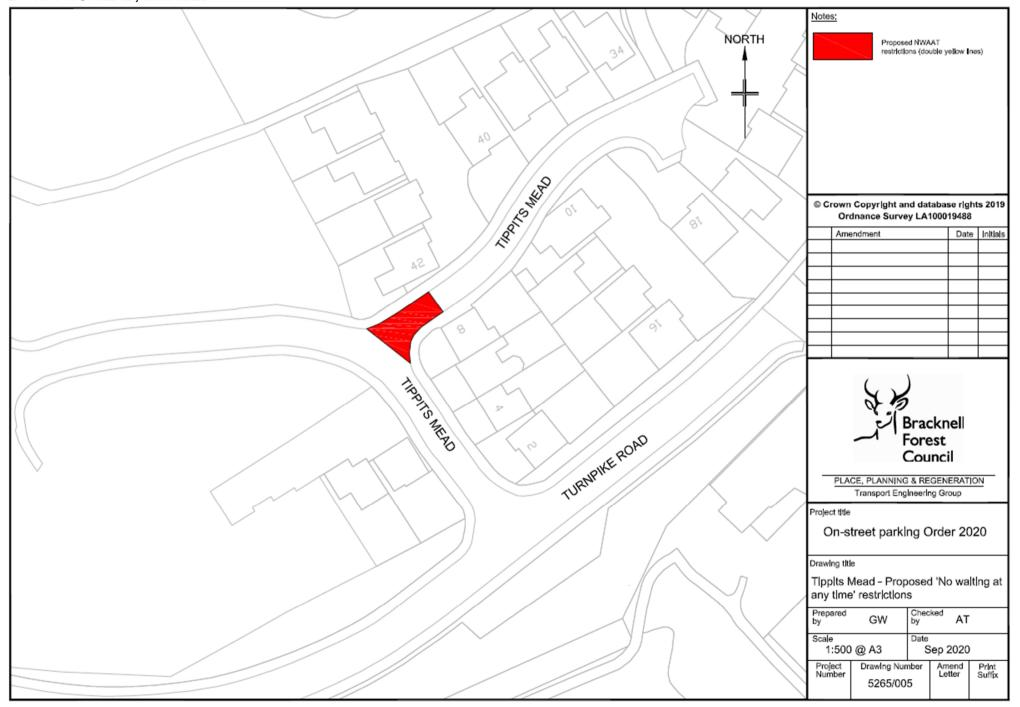
C - LOWER BROADMOOR ROAD & SCHOOL HILL, CROWTHORNE



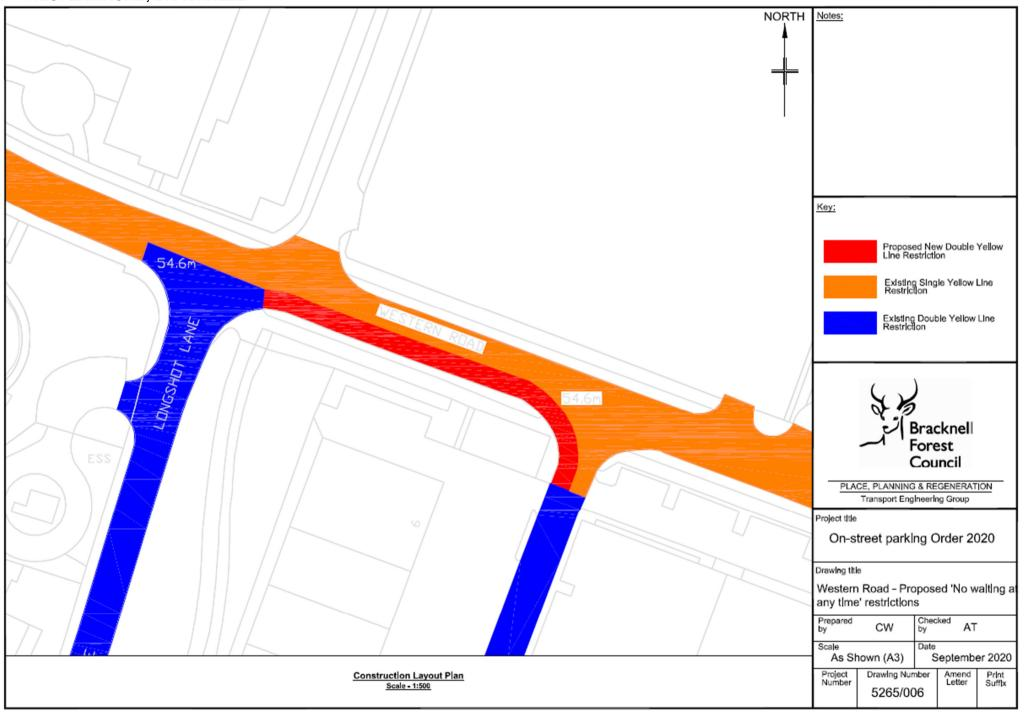
D - SERVICE YARD H, BRACKNELL



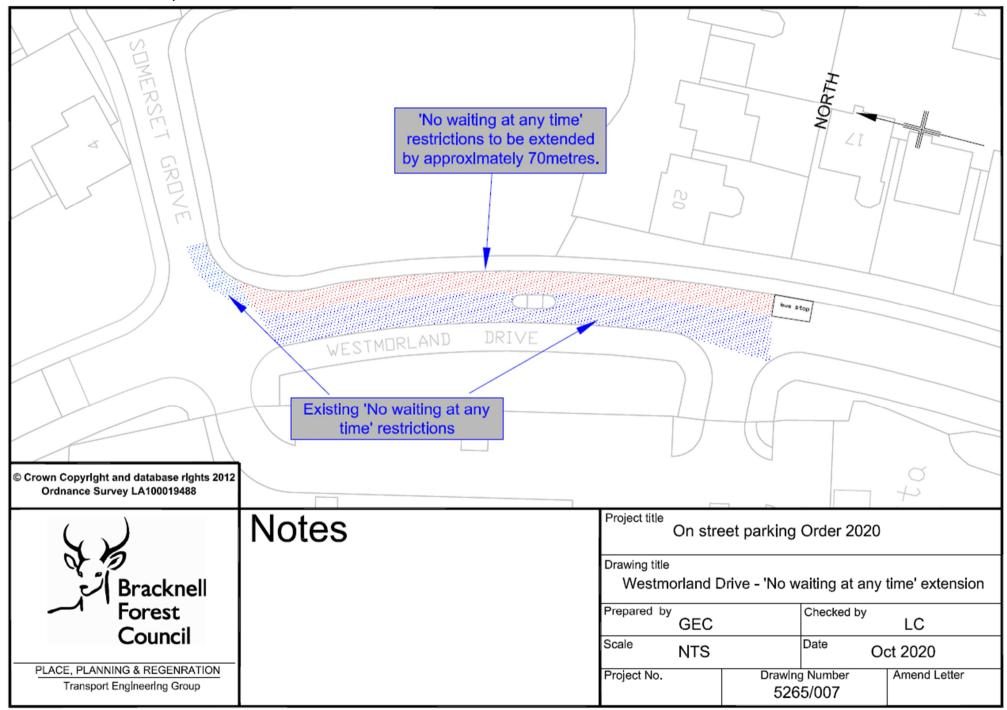
E – TIPPITS MEAD, BINFIELD



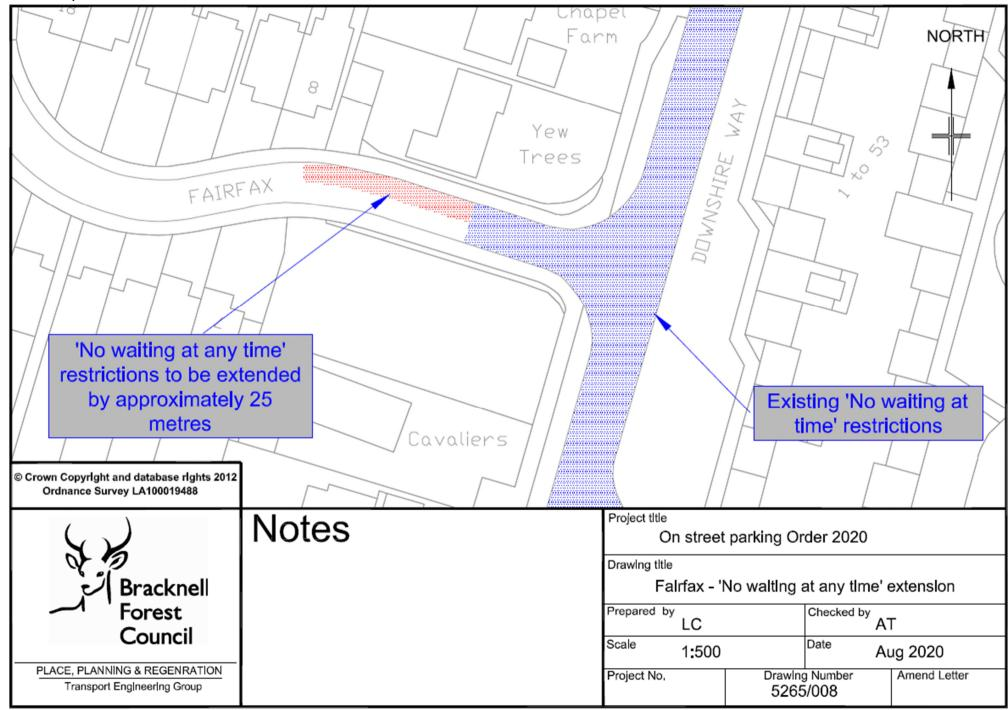
F - WESTERN ROAD, BRACKNELL



G – WESTMORLAND DRIVE, WARFIELD



H - FAIRFAX, BRACKNELL



I - DUKESHILL ROAD, BRACKNELL NORTH 'No waiting at any time' restrictions to be extended by 10 metres Existing 'No waiting at any time' restrictions © Crown Copyright and database rights 2012 54 Ordnance Survey LA100019488 Project title **Notes** On street parking Order 2020 Drawing title Dukeshill Road - 'No waiting at any time' **Bracknell** extension Checked by AT **Forest** Prepared by LC Council Scale Date 1:500 Aug 2020 PLACE, PLANNING & REGENRATION Drawing Number Project No. Amend Letter Transport Engineering Group 5265/009

J - DONCASTLE ROAD, BRACKNELL

